



Istarska županija

🛐 Regione istriana

WP5 – Within Land and Sea

Pilot Action 5.4.2.1. *Mapping of Marine Habitats in the Region of Istria*

Pescara, 17th April 2013.

4th SHAPE Project Meeting, Pescara, 17th April 2013. Latinka Janjanin, Institut for Physical Planning Region of Istria,





Why mapping ?

-The preservation of marine and coastal habitats – the basis for reasonable and sustainable management of the Adriatic Sea
-NATURA 2000 ecological network (Habitat Directive)
-The State Institute for Nature Protection created the proposal of NATURA 2000 areas in Croatia (2008)-proposal was incomplete in regards to the marine part of NATURA 2000
-*The Institute for Physical Planning Region of Istria* began the mapping of marine habitats in 2008 with the aim to designate potential marine NATURA 2000 areas in the Region

-The Institute continued with the systematic mapping of marine habitats (SHAPE, WP5)



4th SHAPE Project Meeting, Pescara, 17th April 2013. Latinka Janjanin, Institut for Physical Planning Region of Istria,

Mapping Area







4th SHAPE Project Meeting, Pescara, 17th April 2013. Latinka Janjanin, Institut for Physical Planning Region of Istria,

WHO?



-Biologist divers, diving instructors and C category skippers

2 workshops:



Mapping of marine habitats, 30-31. August 2011.



Team building, 2-3 September 2011.



- they were obliged to perform a control dive to 40 meters of depth in order to evaluate their readiness, behaviour and orientation under the sea

> 4th SHAPE Project Meeting, Pescara, 17th April 2013. Latinka Janjanin, Institut for Physical Planning Region of Istria,

06.09.2011.- 17. 11.2011.

Three diving pairs were on the boat each day and they performed successive diving, (two dives per day,) meaning six dives per day in total

(55 working days, 293 diving fields)

-Diving instructors (12)



-Biologist SCUBA diver (6)

1679 PU





4th SHAPE Project Meeting, Pescara, 17th April 2013. Latinka Janjanin, Institut for Physical Planning Region of Istria,

-More than 2000 underwater photos, -Over 10 hours video material







4th SHAPE Project Meeting, Pescara, 17th April 2013. Latinka Janjanin, Institut for Physical Planning Region of Istria,

RESULTS

-174 km of Istrian coastal zone have been mapped according to Habitat Directive up to 40 m of depth or to marine belt (300 m)

-6 threatened and rare habitat types important for the EU Natura 2000

-24 national habitat types

-new layers for GIS Atlas of the Adriatic Sea

a la mappatura (SHAPE) delle comunità viventi marine in Adriatio Il mare dell'Istria custode di numerose specie protette







et's arow up together



Istria meridionale: acque cristalline fondali intatti e tanta gorgonia ross










LINK with WP2





Postcards (5200 copies)






Poster (100 copies)

4th SHAPE Project Meeting, Pescara, 17th April 2013. Latinka Janjanin, Institut for Physical Planning Region of Istria,



LINK with WP2





Brochure (750 copies)

DVD cover (500 copies)

Paper bag for DVD (500 copies)



http://shape.istra-istria.hr

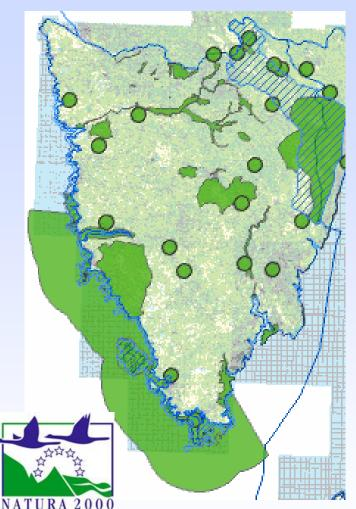
4th SHAPE Project Meeting, Pescara, 17th April 2013. Latinka Janjanin, Institut for Physical Planning Region of Istria,

Proposal NATURA 2000 sites in Istria

-10 areas important for habitats and species which were proposed for the marine NATURA 2000 network, including the area of the National Park "Brijuni"

-Western and Eastern Istrian coast- well-developed and preserved coralligenous community, areas with sand bottom communities, marine caves and *Posidonia* meadows





Let's grow up together Adriatic IPA Cross Border Cooperation 2007-2013

4th SHAPE Project Meeting, Pescara, 17th April 2013. Latinka Janjanin, Institut for Physical Planning Region of Istria,



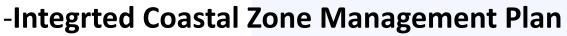
Let's grow up together



Conclusion

The obtained results must become the basis for the future:

-Sustainable management and the use of the Region coastal zone





-Marine NATURA 2000 areas

4th SHAPE Project Meeting, Pescara, 17th April 2013. Latinka Janjanin, Institut for Physical Planning Region of Istria,





Thanks for your attention !



Istarska županija 🦙 Regione istriana

4th SHAPE Project Meeting, Pescara, 17th April 2013. Latinka Janjanin, Institut for Physical Planning Region of Istria,